



# Tuesday, December 1st at 10:30am



#### 79 ACRES OF TURKEY VALLEY TOWNSHIP YANKTON COUNTY TILLABLE LAND AT AUCTION

We will sell the following land at auction at the Wieman Auction Facility at 44628 SD Hwy 44, Marion SD or 1 South and ½ West of Marion SD on:

### TUESDAY DECEMBER 1ST 10:30 AM

It is our privilege to offer this farm located just a 2 ¼ miles south of Center Point, SD in Turkey Valley Township. The new buyer will have the right to farm this tract for the 2021 crop year. This tract would be a great addition for any farmer-operator, investor, or acreage seeker. Come check out the possibilities!

**LAND LOCATION:** From Center Point, SD go 2 <sup>1</sup>/<sub>4</sub> miles south on 448th Ave or from Irene, SD go approx. 4 miles west on SD Hwy 46 & 3 <sup>1</sup>/<sub>2</sub> mile north on 448th Ave.

- FSA shows approx. 75.5 acres tillable with the balance in roadways.
- Currently approx. 27 acres is enrolled in CRP at \$151/acre.
- Approx. 48.5 acres will be available to farm or lease out for the 2021 crop year.
- The predominant soil type is Egan-Ethan-Trent complex with a productivity index of 81.2
- According to the Yankton County treasurer, the 2019 taxes due in 2020 were \$2,099.18
- Property is located in the Irene-Wakonda School District 13-3.

**LEGAL:** The S ½ NE ¼ in Section 17-96N-54W, Yankton County, SD.

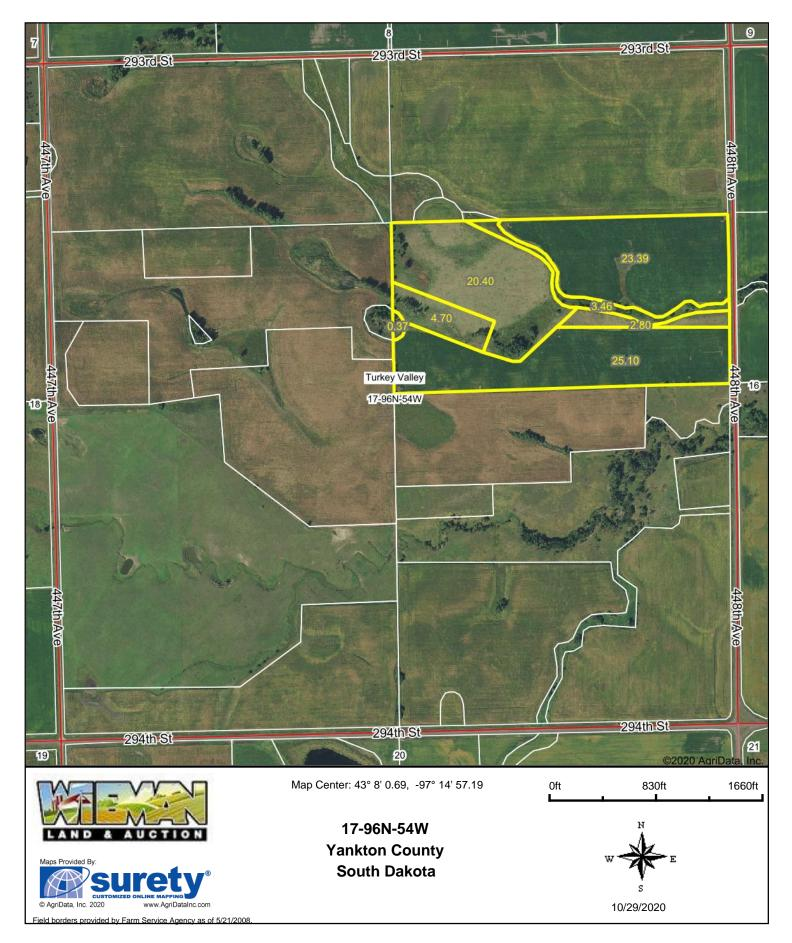
**TERMS:** Cash Sale with 15% nonrefundable down payment on sale day and the balance due on or before Jan 15, 2021. A warranty deed will be provided. Title insurance will be utilized with the cost of an Owner's Policy split 50/50 between the buyer and seller. New buyer will receive full possession for the 2021 Crop Year. Seller will pay all 2020 RE Taxes due in 2021. New buyer to pay all subsequent taxes thereafter. Buyer may be required to sign additional documents at closing as this property will be part of a 1031 exchange for the seller. Buyer will receive 2021 CRP payment and be responsible for transferring and complying with the CRP contract. Property is enrolled in a wind energy contract with Orion Renewable Resources, LLC. Property sold subject to any easement of record and a title commitment will be available to review upon request. Wieman Land & Auction Co., Inc. is representing the sellers in this transaction.

**NOTE:** If a land purchase is in your plans – please check out this great tract. We invite you to view this parcel of land at your convenience. For an information packet, go to www.wiemanauction.com or call our office at 800-251-3111. Auction will be held in the heated Wieman Auction Facility near Marion, SD. Come prepared to buy!

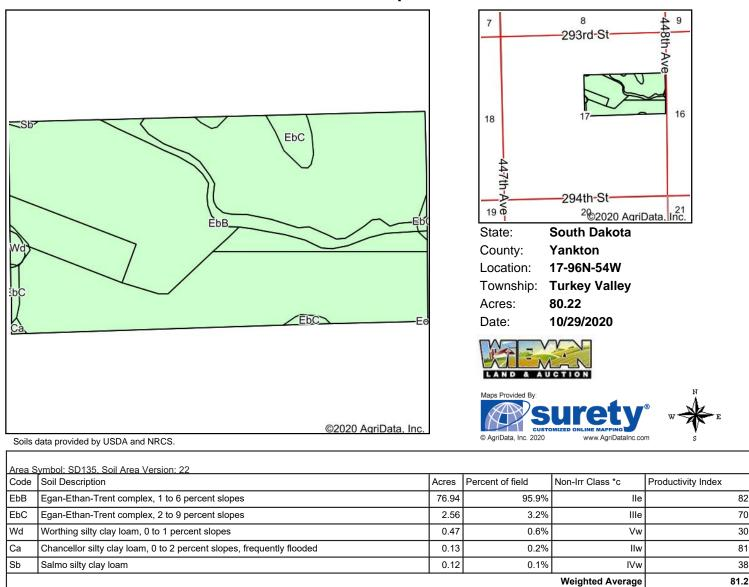
### WAYNE & WANDA HELGAGER – OWNERS

Wieman Land & Auction Co., Inc. 800-251-3111 Marion SD Rich, Kevin, Mike, Derek, & Ryan Wieman Nathan Timmermans, & Ron Leitheiser – Land Brokers www.wiemanauction.com Gary Ward Closing Attorney Viborg, SD 605-326-5282

## **Aerial Map**



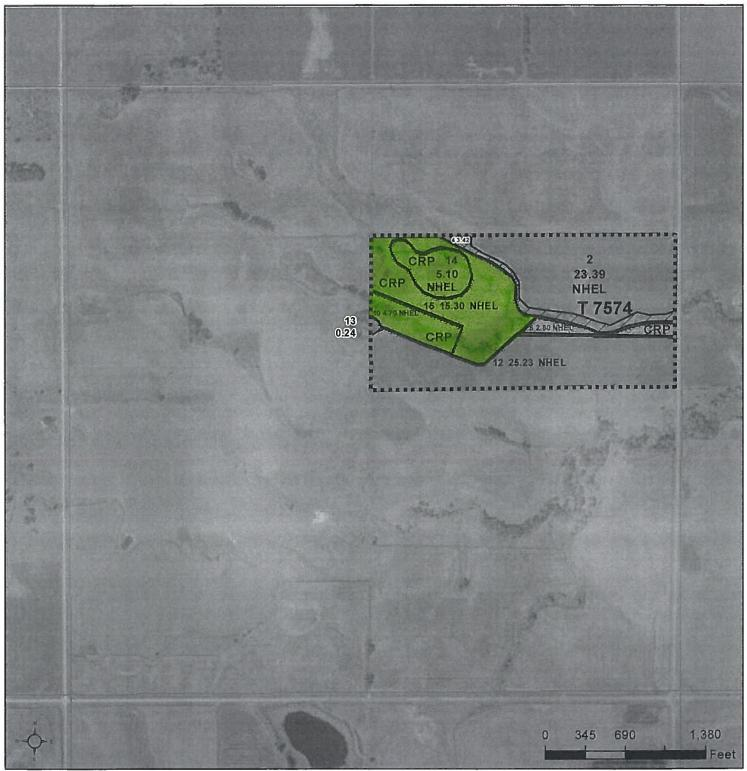
Soils Map



\*c: Using Capabilities Class Dominant Condition Aggregation Method Soils data provided by USDA and NRCS.



United States Department of Agriculture Yankton County, South Dakota



Common Land Unit

Non-Cropland

Tract Boundary

CRP

Wetland Determination Identifiers

- Restricted Use
- ∠ Limited Restrictions
- Exempt from Conservation Compliance Provisions

2019 Program Year Map Created April 05, 2019

Farm 6936

## 17 -96N -54W

United States Department of Agriculture (USDA) Farm Service Agency (FSA) maps are for FSA Program administration only. This map does not represent a legal survey or reflect actual ownership; rather it depicts the information provided directly from the producer and/or National Agricultural Imagery Program (NAIP) imagery. The producer accepts the data 'as is' and assumes all risks associated with its use. USDA-FSA assumes no responsibility for actual or consequential damage incurred as a result of any user's reliance on this data outside FSA Programs. Wetland identifiers do not represent the size, shape, or specific determination of the area. Refer to your original determination (CPA-026 and attached maps) for exact boundaries and determinations or contact USDA Natural Resources Conservation Service (NRCS).

|  | (Con)   |  |   |   | ( )   |  |   |   |
|--|---|--|---|---|---|--|---|---|
| This form is available electronically.   | 5-  |  |   |   |   |  |   | Page 1 of 1   |
| CRP-1 U.S. DEPARTMENT OF A<br>(10-22-15) Commodity Credit Co   |   |  |   | 1. ST. & C<br>LOCAT   | CO CODE & ADMI<br>TION  | N.   | 2. SIGN-UP N  |   |
|  |   |  |   |   | 46 135  |  |   | 52  |
| CONSERVATION RESERVE P   | ROGRAN  | I CONTRACT   | Γ   | 3. CONTE  | RACT NUMBER   |  | 4. ACRES FOR  | RENROLLMENT   |
|  |   |  |   |   | 11215   |  | 25.10   |   |
| 7A. COUNTY OFFICE ADDRESS (Include Zip C<br>YANKTON COUNTY FARM SERVICE AGENCY   | Code)   |  |   | 5. FARM   |   |  | 6. TRACT NUM  | MBER(S)   |
| 2914 BROADWAY<br>YANKTON, SD 57078-0000  |   |  |   | ,   | 0006936   |  |   | 107574  |
|  |   |  |   | 8. OFFER  | R (Select one)  |  | 9. CONTRACT   | PERIOD  |
|  |   |  |   | GENERAL   |   |  | FROM:<br>(MM-DD-YYYY)   | TO:<br>(MM-DD-YYYY)   |
| 7B. TELEPHONE NUMBER (Include Area Code):<br>THIS CONTRACT is entered into between the Com   |   |  |   |   | 1   |  | 9 09-30-2029  |   |
| period from the date the Contract is executed by the<br>such acreage and approved by the CCC and the Pa<br>Contract, including the Appendix to this Contract, en<br>Participant acknowledges that a copy of the Appendix<br>damages in an amount specified in the Appendix if the<br>contained in this Form CRP-1 and In the CRP-1 Appendix<br>OF THE FOLLOWING FORMS: CRP-1; CRP-1 Appendix   | rticipant. Addit<br>titled Appendix<br>ix for the applic<br>he Participant (<br><b>ppendix and</b>  | tionally, the Participa<br>to CRP-1, Conserv<br>cable sign-up period<br>withdraws prior to C<br>any addendum the<br>y addendum there   | ant and<br>vation R<br>I has be<br>CC acc<br>reto. L<br>to; CR                  | CCC agree I<br>Reserve Progr<br>een provided<br>eptance or re<br>BY SIGNING<br>P-2; CRP-2C                                      | to comply with the to<br>ram Contract (referr<br>to such person. Su<br>ajection. The terms<br>THIS CONTRACT<br>; or CRP-2G.                                       | erms a<br>ed to a<br>ch per<br>and o<br>PROD                             | nd conditions cont<br>as "Appendix"). By<br>son also agrees to<br>conditions of this<br>UCERS ACKNOM  | ained in this<br>/ signing below, the<br>pay such liquidated<br>contract are  |
| 10A. Rental Rate Per Acre \$ 152.33  |   |  | T   |   | (See Page 2 for   | addit  | ́   | E. Total Estimated  |
| 10B. Annual Contract Payment       \$ 3,823         10C. First Year Payment       \$   |   | A. Tract No.   | B.  | Field No.   | C. Practice No.   | _  | D. Acres  | Cost-Share  |
|  |   | 0007574  |   | 0014  | CP27  |  | 5.10  | \$ 153  |
| (Item 10C applicable only to continuous signup w<br>the first year payment is prorated.)   | hen   | 0007574  |   | 0016  | CP28  |  | 20.00   | \$ 600  |
| 12. PARTICIPANTS (If more than thre  | e individua   | ls are signing, s  | see P   | age 3.)   |   |  |   | ·   |
| 7101 S WITZKE PL<br>SIOUX FALLS, SD 57108-5923<br>B(1) PARTICIPANT'S NAME AND ADDRESS (Z<br>WAYNE G HELGAGER<br>7101 S WITZKE PL<br>SIOUX FALLS, SD 57108-5923   |   | 0.0<br>2) SHARE<br>_100.0  |   | Dhan<br>(3) SIGNAT  | da Moblog<br>URE Nelog  | ger<br>an  |   | 18-16-2019<br>TE (MM-DD-YYYY)<br>2 <b>-16-19</b>  |
| C(1) PARTICIPANT'S NAME AND ADDRESS (2   |   | 2) SHARE   | %   | (3) SIGNAT  | ÚRE /   |  |   | TE (MM-DD-YYYY)   |
| 13. CCC USE ONLY A. SIGNATURE OF CCC REPRESENTATIVE  |   |  |   |   |   | B. DAT   | B. DATE (MM-DD-YYYY)  |   |
| NOTE: The following statement is made in accorden  | ce with the Prive   | acy Act of 1974 (5 US  | ><br>SC 552a  | - as amended  | d). The authority for   | reques   | ting the information  | identified on this form   |
| is 7 CFR Part 1410, the Commodity Credit C<br>of 2014 (Pub. L. 113-79). The information w<br>information collected on this form may be dis<br>authorized access to the information by statu<br>Farm Records File (Automated). Providing ti<br>ineligibility to participate in and receive benef<br>This information collection is exempted from<br>provisions of appropriate criminal and civil fra<br>COUNTY FSA OFFICE.  | Il be used to dea<br>closed to other<br>te or regulation<br>ne requested inf<br>its under the Co<br>the Paperwork I                         | termine eligibility to p<br>Federal, State, Local<br>and/or as described i<br>iormation is voluntary<br>inservation Reserve F<br>Reduction Act as spe                                | articipat<br>governi<br>in applic<br>. Howe<br>Program<br>cified in             | te in and receir<br>ment agencies<br>able Routine (<br>ver, failure to t<br>n.<br>the Agricultur                                | ve benefits under the<br>s, Tribal agencies, an<br>Uses identified in the<br>furnish the requested<br>al Act of 2014 (Pub. i                                      | Conse<br>d nong<br>Syster<br>inform                                      | ervation Reserve Pro<br>overnmental entities<br>n of Records Notice<br>hation will result in a<br>79, Title I, Subtitle F   | ogram. The<br>s that have been<br>for USDA/FSA-2,<br>determination of<br><sup>c</sup> , Administration). The                          |
| The U.S. Department of Agriculture (USDA) prohibits dis<br>disability, sex, gender identity, religion, reprisal, and whe<br>income is derived from any public assistance program, or<br>prohibited bases will apply to all programs and/or employ<br>alternative means of communication for program informat<br>Individuals who are deaf, hard of hearing, or have speed<br>(800) 877-8339 or (800) 845-6136 (in Spanish).<br>If you wish to file a Civil Rights program complaint of dis<br>http://www.ascr.usda.gov/complaint_filing_cust.htm<br>requested in the form. Send your completed complaint fit<br>Washington, D.C. 20250-9410, by fax (202) 690-7442 or | re applicable, p<br>r protected gen<br>rment activities.<br>tion (e.g., Braili<br>h disabilities an<br>crimination, com<br>1, or at any USD | olitical beliefs, marita<br>etic information in em<br>) Persons with disab<br>e, large print, audiola<br>d wish to file either ar<br>uplete the USDA Prog<br>A office, or call (866) | I status,<br>ployme<br>ilities, w<br>pe, etc.,<br>n EEO c<br>gram Dis<br>632-99 | familial or pai<br>nt or in any pro-<br>rho wish to file<br>) please conta<br>or program cor<br>scrimination C<br>92 to request | rental status, sexual<br>ogram or activity con<br>a program complain<br>ict USDA's TARGET<br>mplaint, please conta<br>omplaint Form, found<br>the form. You may a | orienta<br>ducted<br>t, write<br>Center<br>ct USE<br>t online<br>Iso wri | tion, or all or part of<br>or funded by the De<br>to the address belo<br>at (202) 720-2600<br>A through the Fede<br>at<br>te a letter containing<br>1400 Independence | an individual's<br>epartment. (Not all<br>w or if you require<br>(voice and TDD).<br>ral Relay Service at<br>g all of the information |

N

Original - County Office Copy

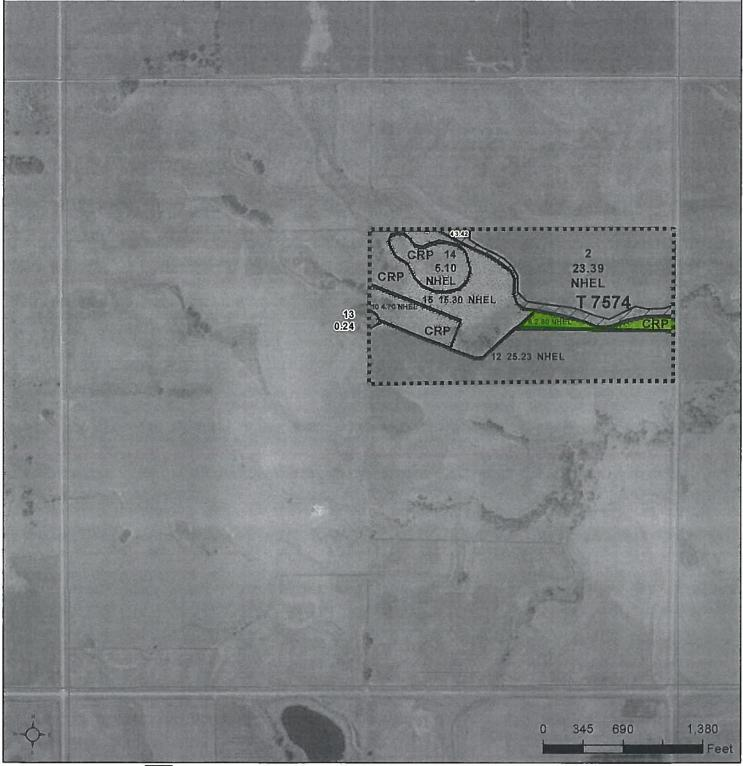
Owner's Copy

Γ

Operator's Copy



United States Department of Agriculture Yankton County, South Dakota



Common Land Unit

Non-Cropland Cropland CRP Tract Boundary PLSS

Wetland Determination Identifiers

- Restricted Use
- Limited Restrictions
- Exempt from Conservation
- Compliance Provisions

2019 Program Year Map Created April 05, 2019

Farm 6936

## 17 -96N -54W

United States Department of Agriculture (USDA) Farm Service Agency (FSA) maps are for FSA Program administration only. This map does not represent a legal survey or reflect actual ownership; rather it depicts the information provided directly from the producer and/or National Agricultural Imagery Program (NAIP) imagery. The producer accepts the data 'as is' and assumes all risks associated with its use. USDA-FSA assumes no responsibility for actual or consequential damage incurred as a result of any user's reliance on this data outside FSA Programs. Wetland identifiers do not represent the size, shape, or specific determination of the area. Refer to your original determination (CPA-026 and attached maps) for exact boundaries and determinations or contact USDA Natural Resources Conservation Service (NRCS).

|  | $\cap$   |   |  | $\bigcirc$   |   |  |  |  |  |
|--|--|---|--|--|---|--|--|--|--|
|  | ~  |   |  |  |   |  |  |  |  |
| This form is available ele<br>CRP-1 U.S.   | DEPARTMENT OF AGRICULTUR   | <b>E</b>  | 1 ST & C   |  | 1 2 50  |  | Page 1 of 1  |  |  |
| (10-22-15)   |  |   |  | 1. ST. & CO CODE & ADMIN.<br>LOCATION  |   |  | 2. SIGN-UP NUMBER  |  |  |
|  |  |   |  | 46 135   |   |  | 52   |  |  |
| CONSERVATIO  | N RESERVE PROGRAM  |   | 3. CONTE   | RACT NUMBER  | 4. AC   |  | RENROLLMENT  |  |  |
|  |  |   |  | 214  |   |  |  |  |  |
| 7A. COUNTY OFFICE AD<br>YANKTON COUNTY FARM<br>2914 BROADWAY<br>YANKTON, SD 57078-00   |  |   | 5. FARM  | NUMBER<br>0006936  | 6. TR   | ACT NUN<br>00  | <b>/BER(S)</b><br>07574  |  |  |
|  |  |   | 8. OFFER   | R (Select one)   | FROM  |  | PERIOD<br>  TO:  |  |  |
| 7B. TELEPHONE NUMBE  | R (Include Area Code): (605) 665-  | 2662  |  |  |   |  | (MM-DD-YYYY)<br>9 <b>09-</b> 30-2029   |  |  |
| period from the date the Con<br>such acreage and approved<br>Contract, including the Appeu<br>Participant acknowledges the<br>damages in an amount speci<br>contained in this Form CRI   | t agrees to place the designated acre-<br>tract is executed by the CCC. The Pa<br>by the CCC and the Participant. Addi-<br>ndix to this Contract, entitled Appendi-<br>tia copy of the Appendix for the appli<br>fied in the Appendix if the Participant<br>P-1 and in the CRP-1 Appendix and<br>MS: CRP-1; CRP-1 Appendix and ar<br>\$ 153.00 | articipant also agrees<br>itionally, the Participa<br>x to CRP-1, Conserv<br>icable sign-up period<br>withdraws prior to C<br>any addendum the<br>ny addendum there   | s to implement on su<br>ant and CCC agree (<br>ration Reserve Prog<br>I has been provided<br>CC acceptance or re<br>rreto. BY SIGNING<br>to; CRP-2; CRP-2C   | ich designated acrea<br>to comply with the te<br>ram Contract (referre<br>to such person. Suc<br>ejection. <b>The terms</b><br><b>THIS CONTRACT I</b>  | age the Conse<br>rms and cond<br>ed to as "Appe<br>ch person also<br><b>and conditio</b><br><b>PRODUCERS</b>  | ervation Pla<br>litions cont<br>andix"). By<br>agrees to<br>as of this<br>ACKNOM   | an developed for<br>ained in this<br>/ signing below, the<br>pay such liquidated<br>contract are   |  |  |
| 10B. Annual Contract Pay   | nent \$428   | A. Tract No.  | B. Field No.   | C. Practice No.  | D. Acr  | res  | E. Total Estimated   |  |  |
| 10C. First Year Payment  | \$   | 0007574   | 0006   | CP21   | 2.8   | 10   | Cost-Share<br>\$ 84  |  |  |
| (Item 10C applicable only to   | continuous signun when   |   |  |  |   |  |  |  |  |
| the first year payment is pro  |  |   |  |  |   |  |  |  |  |
| A(1) PARTICIPANT'S NAM<br>WANDA M HELGAGER<br>7101 S WITZKE PL<br>SIOUX FALLS, SD 5710   |  | (2) SHARE   | (3) SIGNAT   | URE by   |   | (4) DA   | TE (MM-DD-YYYY)  |  |  |
| WAYNE G HELGAGER<br>7101 S WITZKE PL<br>SIOUX FALLS, SD 5710   | 8-5923   | (2) SHARE<br>100.0  | a la   | ure<br>URE   | langer<br>Jacque  | 8  | -16 - 19   |  |  |
|  |  | (2) SHARE   | (3) SIGNAT   | KIRE /   | ,   | (4) DA   | ΤΕ (ΜΜ-DD-ΥΥΥΥ)  |  |  |
| 13. CCC USE ONLY A. SIGNATURE OF OCC REPRESENTATIVE  |  |   |  |  | B. DATE (MM-DD-YYYY)<br>9-18-(7)  |  |  |  |  |
| is 7 CFR Part 1410,<br>of 2014 (Pub. L. 11:<br>information collecte<br>authorized access to<br>Farm Records File<br>ineligibility to partici<br>This information col<br>provisions of approp<br>COUNTY FSA OFF<br>The U.S. Department of Agricu<br>disability, sex, gender identity, i<br>income is derived from any pub<br>prohibited bases will apply to ai<br>alternative means of communic | ture (USDA) prohibits discrimination age<br>eligion, reprisal, and where applicable, p<br>lic assistance program, or protected ger<br>l programs and/or employment activities<br>ation for program information (e.g., Brai<br>of hearing, or have speech disabilities ar   | rter Act (15 U.S.C. 71<br>stermine eligibility to p<br>Federal, State, Local<br>formation is voluntary<br>onservation Reserve f<br>Reduction Act as spe-<br>id other statutes may i<br>ainst its customers, en<br>political beliefs, marita<br>netic information in em<br>s.) Persons with disab<br>lle, large print, audiota | 4 et seq.), the Food S<br>articipate in and recei<br>government agencies<br>in applicable Routine<br>. However, failure to<br>Program.<br>cified in the Agricultur<br>be applicable to the in<br>mployees, and applica<br>al status, familial or pa<br>mployment or in any pr<br>ilities, who wish to file<br>pe, etc.) please conta | Security Act of 1985 (1<br>ive benefits under the<br>s, Tribal agencies, and<br>Uses identified in the<br>furnish the requested<br>formation provided. I<br>formation provided. I<br>onts for employment of<br>rental status, sexual of<br>orgarm or activity cond<br>a program complaint<br>act USDA's TARGET | 6 U.S.C. 3801<br>Conservation I<br>d nongovernme<br>System of Rec<br>information will<br>113-79, Title<br><b>RETURN THIS</b><br>m the basis of ro-<br>rientation, or a<br>ducted or funde<br>write to the ac<br>Center at (202) | et seq.), ar<br>Reserve Printal entities<br>ords Notices<br>I result in a<br>I, Subtitle F<br>COMPLET<br>COMPLET<br>ace, color, I<br>ad by the Du<br>ddress belo | ad the Agricultural Act<br>ogram. The<br>s that have been<br>o for USDA/FSA-2,<br>determination of<br>a determination of<br>Administration). The<br><b>FED FORM TO YOUR</b><br>mational origin, age,<br>an individual's<br>epartment. (Not all<br>wo or if you require<br>(voice and TDD). |  |  |
| If you wish to file a Civil Rights<br>http://www.ascr.usda.gov/co<br>requested in the form. Send yo  | program complaint of discrimination, com<br><b>nplaint_filing_cust.html</b> , or at any USL<br>ir completed complaint form or letter by<br>by fax (202) 690-7442 or email at <b>prog</b>   | DA office, or call (866)<br>mail to U.S. Departme   | 632-9992 to request<br>ent of Agriculture, Dire  | the form. You may al<br>ector, Office of Adjudic   | so write a lette<br>cation, 1400 Inc  |  |  |  |  |

Owner's Copy

Operator's Copy

| South Dakota   |  |  |   | Department of .  | Acriculture                             |                  |                  | FARM:                           |                   |  |
|--|--|--|---|--|---|------------------|------------------|---------------------------------|-------------------|--|
| ankton   |  |  |   | Farm Service A   | •                                       |                  |                  | repared:<br>rop Year:           | 11/10/20 4:02 PM  |  |
| Report ID: FSA   | -156EZ   |  | Abbreviated 156 Farm Record   |  |   |                  |                  | •                               | 1 of 2            |  |
| DISCLAIMER: Th   | is is data extracted   | d from the web farm  | m database. Because of potential messaging failures in MIDAS, ti<br>MIDAS system, which is the system of record for Farm Records. |  |   |                  |                  | -                               |                   |  |
| ind complete rep   | resentation of data  | a contained in the MI  | DAS system, w   | hich is the syste  | m of record                             | for Farm Recor   | ds               |                                 |                   |  |
| Operator Name  |  |  |   |  | Farm Ic                                 | lentifier        |                  |                                 |                   |  |
| arms Associat  | ted with Operato   | or:  |   |  |   |                  |                  |                                 |                   |  |
| ARC/PLC G/I/F  | Eligibility: Eligib  | le   |   |  |   |                  |                  |                                 |                   |  |
| ransferred Fro   | om: 46027 - 0005   | 520  |   |  |   |                  |                  |                                 |                   |  |
| CRP Contract N   | lumber(s): 11214   | 4, 11215   |   |  |   |                  |                  |                                 |                   |  |
| Farmland   | Cronland   | DCP  | WDD   | WDD  | -                                       | CRP              |                  | Farm                            | Number of         |  |
|  | Cropland   | Cropland   | WBP   | WRP  | EWP                                     | Cropland         | GRP              | Status                          | Tracts            |  |
| 80.18  | 76.52  | 76.52  | 0.0   | 0.0  | 0.0                                     | 27.9             | 0.0              | Active                          | 1                 |  |
| State<br>Conservation  | Other<br>Conservation  | Effective<br>DCP Cropland  | Double<br>Cropped   | MPL/FWP  |   | tive<br>od       |                  |                                 |                   |  |
| 0.0  | 0.0  | 48.62  | 0.0   | 0.0  | 0                                       | .0               |                  |                                 |                   |  |
|  |  | n Alfan - Alfan Alfan  |   | ARC/PL   | 0                                       |                  |                  |                                 |                   |  |
| PLC  |  | ARC-CO   | ARC   |  | PLC-Def                                 | ault             | ARC-CO-Def       | ault                            | ARC-IC-Defaul     |  |
| NONE   | Ē  | NONE   | CORN,   | SOYBN  | NONE                                    | Ē                | NONE             |                                 | NONE              |  |
|  |  |  |   |  |   |                  |                  |                                 |                   |  |
| Сгор   |  | ase<br>eage  |   |  | CCC-505<br>P Reduction                  |                  |                  |                                 |                   |  |
| CORN   |  | eaye<br>8.1  |   | 103  | 0.00                                    |                  |                  |                                 |                   |  |
| SOYBEANS   |  | .52  |   | 32   | 27.20                                   |                  |                  |                                 |                   |  |
| fotal Base Acre  |  | .62  |   | ΥL.  | £1.2U                                   |                  |                  |                                 |                   |  |
|  |  |  |   |  |   |                  |                  |                                 |                   |  |
|  |  |  |   |  |   |                  |                  |                                 |                   |  |
| Tract Number: 7  | 7574 De  | scription SNF 17   | 96-54 - Yanki   | ton Co   |   |                  |                  |                                 |                   |  |
|  |  | scription SNE 17-  |   |  | tion: Vankt                             | an SD            |                  |                                 |                   |  |
| SA Physical Lo   | ocation : Yank   | -  |   | ton Co<br>Physical Loca  | tion: Yankte                            | on, SD           |                  |                                 |                   |  |
| SA Physical Lo<br>BIA Range Unit   | ocation : Yank<br>Number:  | tton, SD   | ANS   | Physical Loca  | <b>tion:</b> Yankte                     | on, SD           |                  |                                 |                   |  |
| SA Physical Lo<br>BIA Range Unit<br>IEL Status: N  | ocation : Yank<br>Number:<br>NHEL: no agricultu  | ton, SD<br>ural commodity plar   | ANSI  | Physical Loca  | <b>tion:</b> Yankte                     | on, SD           |                  |                                 |                   |  |
| SA Physical Lo<br>BA Range Unit<br>IEL Status: N<br>Vetland Status:  | ocation : Yank<br>Number:<br>NHEL: no agricultu<br>: Tract contain   | tton, SD   | ANSI  | Physical Loca  | tion: Yankto                            | on, SD           |                  |                                 |                   |  |
| SA Physical Lo<br>BIA Range Unit   | ocation : Yank<br>Number:<br>NHEL: no agricultu<br>: Tract contain   | ton, SD<br>ural commodity plar   | ANSI  | Physical Loca  | tion: Yanktı                            | on, SD           |                  |                                 |                   |  |
| SA Physical Lo<br>BIA Range Unit<br>IEL Status: N<br>Vetland Status:<br>WL Violations:   | ocation : Yank<br>Number:<br>NHEL: no agricultu<br>: Tract contain<br>None   | tton, SD<br>ural commodity plar<br>as a wetland or farm  | ANS   | Physical Loca  |   |                  |                  | CRP                             |                   |  |
| SA Physical Lo<br>BIA Range Unit<br>IEL Status: N<br>Vetland Status:<br>WL Violations:<br>Farmland   | ocation : Yank<br>Number:<br>NHEL: no agricultu<br>: Tract contain<br>None<br>Cropland                                 | ural commodity plan<br>s a wetland or farm   | ANS<br>nted on undete<br>ed wetland   | Physical Loca<br>ermined fields<br>WBP   | WRP                                     | EW               | /P Cr            | opland                          | GRP               |  |
| SA Physical Lo<br>BIA Range Unit<br>IEL Status: N<br>Vetland Status:<br>WL Violations:<br>Farmland<br>80.18  | ocation : Yank<br>Number:<br>NHEL: no agricultu<br>: Tract contain<br>None<br>Cropland<br>76.52                        | tton, SD<br>ural commodity plan<br>is a wetland or farm<br>d DCP Cro<br>76.5   | ANS<br>nted on undete<br>ed wetland<br>pland<br>2   | Physical Loca<br>ermined fields<br>WBP<br>0.0                                    | <b>WRP</b><br>0.0                       |                  | /P Cr            |                                 | <b>GRP</b><br>0.0 |  |
| SA Physical Lo<br>BIA Range Unit<br>HEL Status: N<br>Vetland Status:<br>WL Violations:<br>Farmland<br>80.18<br>State   | ocation : Yank<br>Number:<br>NHEL: no agricultu<br>: Tract contain<br>None<br>Cropland                                 | tton, SD<br>ural commodity plar<br>is a wetland or farm<br>d DCP Cro<br>76.5<br>ner E  | ANS<br>nted on undete<br>red wetland<br>pland<br>2<br>ffective  | Physical Loca<br>ermined fields<br>WBP<br>0.0<br>Double                          | <b>WRP</b><br>0.0                       | <b>EW</b><br>0.0 | /P Cro<br>D<br>N | opland<br>27.9<br>ative         |                   |  |
| SA Physical Lo<br>BA Range Unit<br>IEL Status: N<br>Vetland Status:<br>WL Violations:<br>Farmland<br>80.18   | ocation : Yank<br>Number:<br>NHEL: no agricultu<br>Tract contain<br>None<br>Cropland<br>76.52                          | tton, SD<br>ural commodity plar<br>is a wetland or farm<br>d DCP Cro<br>76.5<br>ner E<br>rvation DCP                                 | ANS<br>nted on undete<br>ed wetland<br>pland<br>2   | Physical Loca<br>ermined fields<br>WBP<br>0.0                                    | <b>WRP</b><br>0.0                       | EW               | /P Cro<br>D<br>N | opland<br>27.9<br>lative<br>Sod |                   |  |
| SA Physical Lo<br>BIA Range Unit<br>IEL Status: N<br>Vetland Status:<br>WL Violations:<br>Farmland<br>80.18<br>State<br>Conservation                               | ocation : Yank<br>Number:<br>NHEL: no agricultu<br>: Tract contain<br>None<br>Cropland<br>76.52<br>Oth<br>Consei       | tton, SD<br>ural commodity plar<br>is a wetland or farm<br>d DCP Cro<br>76.5<br>ner E<br>rvation DCP                                 | ANS<br>nted on undete<br>red wetland<br>pland<br>2<br>ffective<br>Cropland  | WBP<br>0.0<br>Double<br>Cropped  | <b>WRP</b><br>0.0                       | <b>EW</b><br>0.0 | /P Cro<br>D<br>N | opland<br>27.9<br>ative         |                   |  |
| SA Physical Lo<br>BIA Range Unit<br>IEL Status: N<br>Vetland Status:<br>WL Violations:<br>Farmland<br>80.18<br>State<br>Conservation<br>0.0                        | ocation : Yank<br>Number:<br>HEL: no agricultu<br>Tract contain<br>None<br>Cropland<br>76.52<br>Ott<br>Conser<br>0.    | tton, SD<br>ural commodity plar<br>is a wetland or farm<br>d DCP Cro<br>76.5<br>ner E<br>rvation DCF<br>0<br>Base                    | ANS<br>nted on undete<br>red wetland<br>pland<br>2<br>ffective<br>Cropland<br>48.62   | Physical Loca<br>ermined fields<br>WBP<br>0.0<br>Double<br>Cropped<br>0.0<br>0.0 | <b>WRP</b><br>0.0                       | <b>EW</b><br>0.0 | /P Cro<br>D<br>N | opland<br>27.9<br>lative<br>Sod |                   |  |
| SA Physical Lo<br>BA Range Unit<br>IEL Status: N<br>Vetland Status:<br>WL Violations:<br>Farmland<br>80.18<br>State<br>Conservation<br>0.0<br>Crop                 | ocation : Yank<br>Number:<br>IHEL: no agricultu<br>: Tract contain<br>None<br>Cropland<br>76.52<br>Ott<br>Consei<br>0. | tton, SD<br>ural commodity plar<br>is a wetland or farm<br>d DCP Cro<br>76.5<br>ner E<br>rvation DCF<br>0<br>Base<br>Acreage         | ANSI<br>nted on undete<br>red wetland<br>2<br>ffective<br>Cropland<br>48.62<br>PL<br>Yie  | WBP<br>0.0<br>Double<br>Cropped<br>0.0<br>C CCC-<br>eld CRP Red                  | WRP<br>0.0<br>d<br>505<br>uction        | <b>EW</b><br>0.0 | /P Cro<br>D<br>N | opland<br>27.9<br>lative<br>Sod |                   |  |
| SA Physical Lo<br>BA Range Unit<br>IEL Status: N<br>Vetland Status:<br>WL Violations:<br>Farmland<br>80.18<br>State<br>Conservation<br>0.0                         | ocation : Yank<br>Number:<br>IHEL: no agricultu<br>: Tract contain<br>None<br>Cropland<br>76.52<br>Ott<br>Consei<br>0. | tton, SD<br>ural commodity plar<br>is a wetland or farm<br>d DCP Cro<br>76.5<br>ner E<br>rvation DCF<br>0<br>Base                    | ANS<br>nted on undete<br>red wetland<br>pland<br>2<br>ffective<br>Cropland<br>48.62   | WBP<br>0.0<br>Double<br>Cropped<br>0.0<br>C CCC-<br>Id CRP Red                   | WRP<br>0.0<br>d<br>505<br>uction        | <b>EW</b><br>0.0 | /P Cro<br>D<br>N | opland<br>27.9<br>lative<br>Sod |                   |  |
| SA Physical Lo<br>BIA Range Unit<br>IEL Status: N<br>Vetland Status:<br>WL Violations:<br>Farmland<br>80.18<br>State<br>Conservation<br>0.0<br>Crop                | ocation : Yank<br>Number:<br>IHEL: no agricultu<br>Tract contain<br>None<br>Cropland<br>76.52<br>Ott<br>Conser<br>0.   | tton, SD<br>ural commodity plar<br>is a wetland or farm<br>d DCP Cro<br>76.5<br>ner E<br>rvation DCF<br>0<br>Base<br>Acreage         | ANSI<br>nted on undete<br>red wetland<br>2<br>ffective<br>Cropland<br>48.62<br>PL<br>Yie  | WBP<br>0.0<br>Double<br>Cropped<br>0.0<br>C CCC-<br>Id CRP Red                   | <b>WRP</b><br>0.0<br>d<br>505<br>uction | <b>EW</b><br>0.0 | /P Cro<br>D<br>N | opland<br>27.9<br>lative<br>Sod |                   |  |
| SA Physical Lo<br>BA Range Unit<br>IEL Status: N<br>Vetland Status:<br>WL Violations:<br>Farmland<br>80.18<br>State<br>Conservation<br>0.0<br>Crop<br>CORN<br>SOYB | ocation : Yank<br>Number:<br>IHEL: no agricultu<br>Tract contain<br>None<br>Cropland<br>76.52<br>Ott<br>Conser<br>0.   | tton, SD<br>ural commodity plar<br>is a wetland or farm<br>d DCP Cro<br>76.5<br>ner E<br>rvation DCF<br>0<br>Base<br>Acreage<br>38.1 | ANSI<br>nted on undete<br>red wetland<br>2<br>ffective<br>Cropland<br>48.62<br>PL<br>Yie<br>10                                    | WBP<br>0.0<br>Double<br>Cropped<br>0.0<br>C CCC-<br>Id CRP Red                   | <b>WRP</b><br>0.0<br>d<br>505<br>uction | <b>EW</b><br>0.0 | /P Cro<br>D<br>N | opland<br>27.9<br>lative<br>Sod | 0.0               |  |

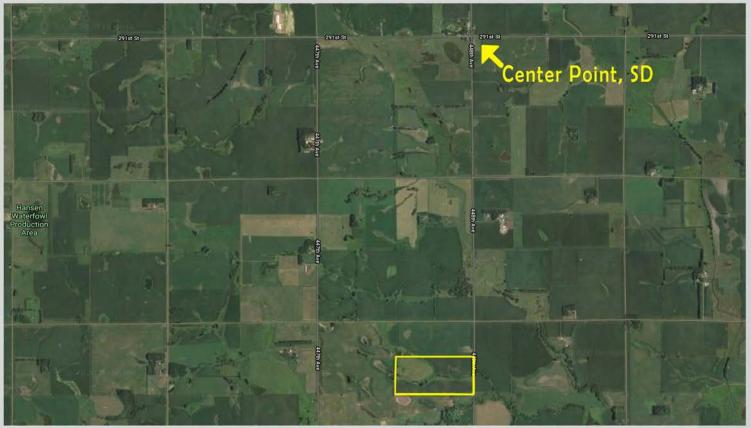
Other Producers: None



## NOTES



## 79 ACRES! Farm land just 2 1/4 miles south of Center Point, SD!



TERMS: Cash Sale with 15% nonrefundable down payment on sale day and the balance due on or before Jan 15, 2021. A warranty deed will be provided. Title insurance will be utilized with the cost of an Owner's Policy split 50/50 between the buyer and seller. New buyer will receive full possession for the 2021 Crop Year. Seller will pay all 2020 RE Taxes due in 2021. New buyer to pay all subsequent taxes thereafter. Buyer may be required to sign additional documents at closing as this property will be part of a 1031 exchange for the seller. Buyer will receive 2021 CRP payment and be responsible for transferring and complying with the CRP contract. Property is enrolled in a wind energy contract with Orion Renewable Resources, LLC. Property sold subject to any easement of record and a title commitment will be available to review upon request. Wieman Land & Auction Co., Inc. is representing the sellers in this transaction.

Tuesday December 1st at 10:30am



44628 SD HWY 44, MARION SD WIEMANAUCTION.COM

PHONE: 800-251-3111 FAX: 605-648-3102

"WE SELL THE EARTH AND EVERYTHING ON IT!"